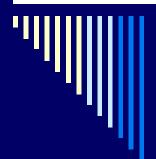


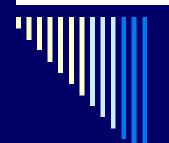
Re-evaluation of Recreational Uses in the Engineered Channels of the Los Angeles River Watershed

September 27, 2010



#### Presentation Outline

- Background
- ☐ Scope of the Project
- Potential Outcomes
- □ Preliminary Schedule
- □ Stakeholder Involvement



## Background

- Stakeholder Concerns
  - Engineered channels unsafe for recreation during storm events
- Stakeholder Efforts
  - Provide increased recreational opportunities in urban streams through restoration



# Background (cont'd)

- □ 2003 Basin Plan Amendment (Resolution No. 2003-10)
  - Suspension of REC uses and associated bacteria water quality objectives during & immediately following storm events
- □ 2005 Basin Plan Amendment (SB Resolution No. 2005-0015)
  - Removal of REC-1 Reach 1 of Ballona Creek
  - Development & designation of sub-category of REC-1
     Reach 2 of Ballona Creek
- □ 2008-10 Triennial Review
  - Recreational use evaluation prioritized



# Scope of Proposed Project

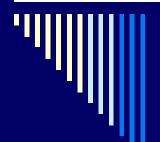
- Re-assess actual and potential REC-1 uses of engineered waterbodies in the Los Angeles River Watershed
  - Evaluate magnitude and frequency of REC-1 use in Reaches 1-6 of Los Angeles River
  - Determine nature and extent of recreational use in all engineered tributaries

#### Los Angeles River Watershed Engineered Channels Angeles Rive Pacific Ocean Legend Engineered Channels LARiverMapReaches2 ■ Potential BU Existing or Intermittent BU Other Streams Lakes California Regional **Water Quality Control Board** Watershed Boundary Los Angeles Region 320 W. 4th St., Suite 200 Los Angeles, CA 90013



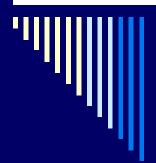
## Components of REC Use Assessment

- ☐ Field Monitoring
  - Visual observations
  - Photo documentation
  - WQ Monitoring/Measurements
  - On-site user surveys
- □ Data/Information collection & analysis
  - water quality, flow, water levels, hydrologic modifications
- □ Recreational Use Surveys (electronic)
- □ Review of plans for future recreational use



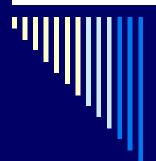
# Potential Outcomes of REC Use Re-evaluation

- Determination that :
  - □ REC-1 use should be modified (sub-category)
  - □ REC-1 use should be removed
  - □ REC-1 use is a potential use
  - □ REC-1 use is existing



# Developing Use Sub-categories

- ☐ States can adopt sub-categories of a use to further refine designated uses
- □ Existing uses can be sub-categorized
- □ Regional Board sub-categorized REC-1 use in Reach 2 of Ballona Creek
  - Limited REC-1 (LREC-1)



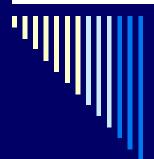
# Removing a Designated Use

- ☐ Federal regulations provide conditions under which a designated use may be removed
- EPA guidance provides additional factors to be considered in determining REC-1 is not an existing use
- Existing uses cannot be removed



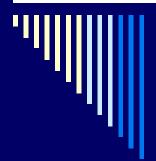
# Determining Potential Uses

- ☐ To confirm a potential use, per the Basin Plan, consider (not limited to):
  - Plans for future use
  - Potential for future use
  - Designation as a Regional Board goal
  - Public desire for future use



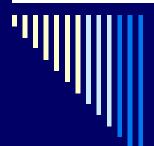
# Determining Existing Uses

- □ CWA (1972) Rebuttable Presumption
- To confirm or establish an existing use, per EPA:
  - Use present in a waterbody on or after November 28, 1975
  - Water quality sufficient to support such uses on or after November 28, 1975



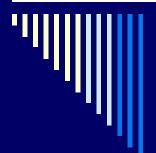
# Summary of Potential Outcomes

Outcome	<b>Existing Use</b>	Potential Use
Sub-categorize	<b>√</b>	
Remove	Not applicable	<b>√</b>
Confirm	<b>✓</b>	<b>✓</b>
Upgrade	Not applicable	<b>√</b>



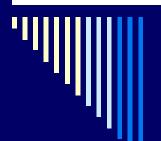
## Preliminary Schedule

- ☐ Field Reconnaissance & Fall Use Survey?
  - Oct 2010 Dec 2010
- ☐ Winter Use Survey
  - Dec 2010 Feb 2011
- Spring Use Survey
  - Mar 2011 May 2011
- Summer Use Survey
  - June 2011 mid Sept 2011



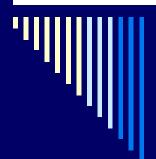
# Preliminary Schedule (cont'd)

- ☐ Development of LA River RECUR Report and any proposed Basin Plan Amendments
  - Fall 2011
- Noticing of Report and any proposed Basin Plan Amendments
  - Winter 2011/12
- Board consideration of any proposed Basin Plan Amendments
  - Spring 2012



# Stakeholder Participation

- □ LAR REC Use Re-assessment (RECUR) Committee
  - Coordinate recreational use surveys
  - Collect and compile relevant data and information
- ☐ Field work
  - Conduct field surveys
- Workshops
  - Quarterly to receive updates and provide input
- Comments



# Questions? Comments?

Ginachi Amah
<a href="mailto:gamah@waterboards.ca.gov">gamah@waterboards.ca.gov</a>
(213) 576-6685